

Research Guide

HOPKINS COUNTY, TEXAS RESEARCH GUIDE

by Cyndi Harlin 2016©

Cover photo: Hopkins County Courthouse, located in Sulphur Springs, Texas. Photographed and designed by Cyndi Harlin¹

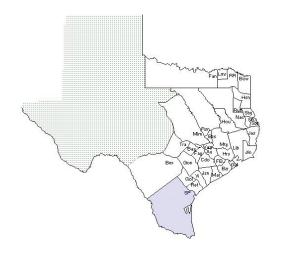
¹ Hopkins County Courthouse photograph, 2016; digital image, privately held by Cyndi Harlin [ADDRESS FOR PRIVATE USE,] Sulphur Springs, Texas, 2016.

TABLE OF CONTENTS

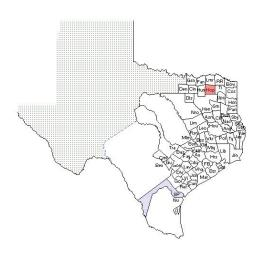
HISTORY	Page 4
Communities & Towns	Page 6
SCHOOL DISTRICTS	Page 9
Churches	Page 13
CEMETERIES	Page 16
Repositories:	
HOPKINS COUNTY COURTHOUSE & ANNEX	Page 21
HOPKINS COUNTY GENEALOGICAL SOCIETY	Page 24
Museums	
HOPKINS COUNTY MUSEUM AND HERITAGE PARK	Page 34
Southwest Dairy Museum	Page 35
ON-LINE DATABASES	Page 36
Source List	Page 37

HISTORY OF HOPKINS COUNTY

Though originally inhabited by the Caddo, and later Cherokee Indian tribes, the first evidence found of settlement by white pioneers was 1837. Hopkins County was formally established as a county of Texas in March of 1846 in the northeastern region of the state. The district, named for pioneer David Hopkins, was initially comprised of portions of Lamar and Nacogdoches Counties. Created at the geographic center of the county, as required by law at the time, the town of Tarrant was the original county seat. By act of the state legislature, the government seat was moved to the current location of Sulphur Springs [previously known as Bright Star] in 1870, during the post-Civil War Reconstruction Era. The land area of the county was reduced several times from the formation in 1846 through 1871, leaving us with the present day boundaries. Hopkins County now encompasses an area of 789 square miles.



1846 ⁴ [Prior to formation of Hopkins County]



1847 ⁵

Founded in the latter part of the 1840's, Bright Star was a haven for the early settlers with more than 100 natural springs rising up from the ground. After being named the county seat in 1870, the city was renamed to Sulphur Springs in 1871. The new name was useful in the endeavor of marketing the area as a health resort, due to the "healing waters" of the mineral springs which ran freely from beneath the Hopkins County soil. By 1872, a new railroad line had been extended to the town of Mineola, and tourist and settlers were enticed to the area to enjoy the benefits of the healing springs and "Sulphur Baths."

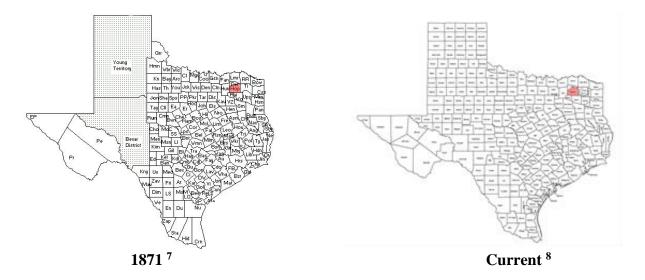
² Fenstermacher, Sam, "Texas Escapes," *Hopkins County, Texas*, (http://www.texasescapes.com/Counties/Hopkins-County-Texas.htm: accessed 12 July 2016).

³ Gilbert, Bob and Michelle, "Hopkins County," Handbook of Texas Online, (http://www.tshaonline.org/handbook/online/articles/hch18: 6 July 2016).

⁴ Map of U.S., "Maps of Texas" Texas County Formation, 1846, (http://www.mapofus.org/texas/: accessed 12 July 2016).

⁵ Map of U.S., "Maps of Texas" *Texas County Formation*, 1847, (http://www.mapofus.org/texas/: accessed 12 July 2016).

⁶ City of Sulphur Springs, *History* (http://www.sulphurspringstx.org/general_information/history.php: accessed 20 July 2016).



Transportation by rail continued to expand to Hopkins County, when the East Line and Red River Railroad, which provided connections to Jefferson and Greenville, extended to Hopkins County in 1876 and by 1887 the St. Louis, Arkansas and Texas Railway supplied a direct connection to Sherman.

Aside from the touted medicinal benefits, the springs allowed for crops to thrive, which contributed greatly to Hopkins County becoming an agricultural forerunner. Though many grain-crops and vegetables were grown, the main crop became cotton and remained so for many years. At its peak production, as reported on the 1930 census, cotton farms accounted for more than 66% of all improved acreage within Hopkins County.



In the late 1930s, farming shifted from cotton to milk production. In order to attract a milk-processing plant, the county residents approved a bond package which would provide the funding for pavement of roads in Hopkins County, in the late 1920s. The bulk of the work was completed by the mid 1930s and in 1937 a processing plant was opened by the Carnation Milk Company. This opened the door for larger-scale dairy operations to function in Hopkins County and by 1949, approximately 200 class-A dairy farms were established here. Hopkins County was recognized as the Dairy Capital of Texas by mid-century, as they had become the leader in milk production in

the state. The dairy industry continued to grow in the county, with approximately 500 dairies operating in 1990, accounting for almost 17% of the state's milk production. Though the number of dairies has decreased drastically, Hopkins County was still ranked twelfth in the state in milk production as of 2012. The state is milk production as of 2012.

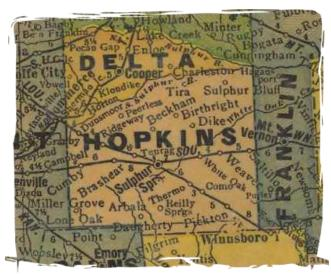
⁷ Map of U.S., "Maps of Texas" *Texas County Formation*, 1871, (http://www.mapofus.org/texas/: accessed 12 July 2016).

⁸ Texas Association of Counties, *Texas County Map*, (https://www.county.org/texas-county-government/resources/Documents/CountyMap.pdf: accessed 12 July 2016).

⁹ Gilbert, "Hopkins County," Handbook of Texas Online.

¹⁰City of Sulphur Springs, *History* (http://www.sulphurspringstx.org/general_information/history.php: accessed 20 July 2016); Sellers, John A., *History of Sulphur Springs Texas*, Hopkins County Chamber of Commerce, (http://www.sulphurspringstx.com/pages/HistoryofSulphurSprings1: accessed 24 July 2016); *Carnation Milk Plant – Sulphur Springs 1930's*, digital image, *Hopkins County TXGenWeb: Photos*, (http://www.rootsweb.ancestry.com/~txhopkin/photos.html: accessed 24 July 2016).

COMMUNITIES & TOWNS OF HOPKINS COUNTY



1940's Map illustrating communities within Hopkins County,

along with bordering counties of Delta (north), Franklin (east), Rains (south/southwest), Wood (south) and Hunt (west) Counties. 11



Current Map illustrating communities within Hopkins County,

along with bordering counties of Delta (north), Franklin (east), Rains (south/southwest), Wood (south) and Hunt (west) Counties. 12

¹¹ Hopkins County 1940s Map; digital image, Texas Escapes: Hopkins County Maps (http://www.texasescapes.com/Counties/Hopkins-County-Texas.htm: accessed 19 July 2016).

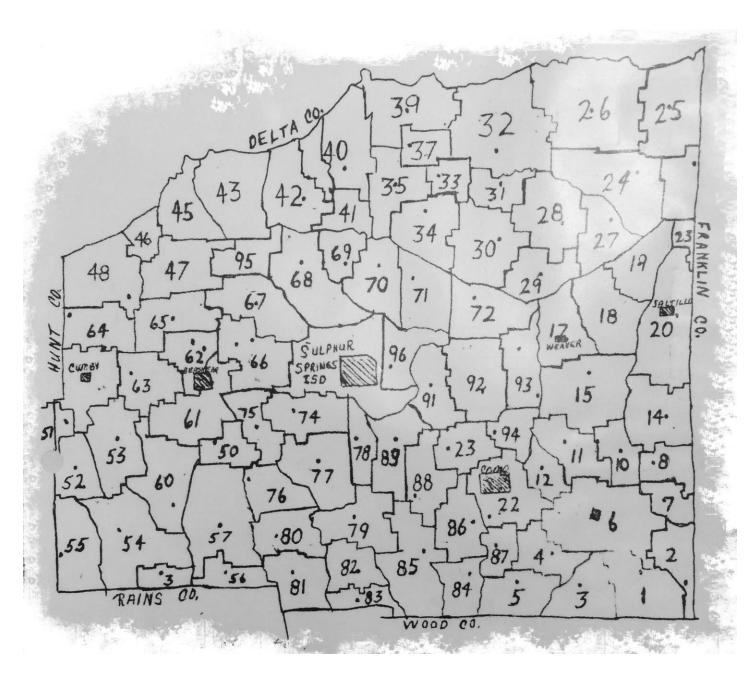
¹² Hopkins County Map, digital image, Texas Almanac (http://texasalmanac.com/topics/government/hopkins-county: accessed 20 July 2016).

Communities and towns, located within Hopkins County, both current and historic 13:

		Currently			Currently
Name	Established	Exists	Name	Established	Exists
Addran	1857		Adrin	1850	
(Corinth)					
Arbala	1857	✓	Ash Grove	1855	
Beckham	1864	✓	Bethel	1853	
			(Askew)		
Birthright	1870	✓	New Birthright	1948	✓
(Lone Star)					
Black Oak	1854	✓	Bonanza	1870	✓
Booth Hill			Branom	1845	
Branom Creek			Brashear	1898	✓
Brinker	1845	✓	Bucksnort		
Buggy Whip Creek			Camp's Lake		
Caney	1856	✓	Caney Creek		
Century Lake			Coffee Creek		
(now combined with					
Lake Sulphur Springs)					
Clendening Creek			Como	1845	✓
Como Oil Field			Connor		✓
Cornersville	1869		Cumby	1842	✓
			(Black Jack Grove)		
Dillon	1903		Divide	1880	✓
Dunsmoor			Emblem	1876	✓
East Caney		✓	Evan's Point	1887	
Fabius	1902		Flora	1860	✓
Forest Academy	ca 1850		Gafford Chapel	1881	✓
Glade Creek			Gold Hill		
Greenpond	1870	✓	Greenview	1845	✓
Greenwood	1859	✓	Gum Pole		
Hager			Harmony		✓
Harris Store			Hatchettville	1886	✓
(Hurt's Gin)					
Hulsey	ante 1901		Independence	1888	
Kennedy Creek			Lake Coleman	1904	✓
Lake Fork	1871	✓	Line	1902	
Lynch	1901		Mahoney	1900	✓
			(White Oak)		
Macidonia	1885		Martin Springs	1873	✓
Merrid's Creek			Merit Creek		
Mill Branch			Miller Grove	1848	✓

¹³ Adams, Florence Chapman, "Communities in Hopkins County," *Hopkins County and Our Heritage*, (unknown publisher, ca 1976) p. 21-113; digital images, *FamilySearch.org* (https://dcms.lds.org/delivery/DeliveryManagerServlet?dps_pid=IE6215186: accessed 19 July 2016).

		Currently			Currently
Name	Established	Exists	Name	Established	Exists
Mitchell Creek			Mitchell Creek Oil Field	10.10	√
Mt Zion		✓	Nelta	1843	✓
			(Pleasant Hill)		
New Hope			North Caney		✓
	10.10		(Cherry Grove)	1016	
North Hopkins	1943	✓	North Liberty	1846	✓
0.1.0	1070		(Mt. Sterling)	1070	
Oak Grove	1850		Oak Dale	1850	
(Pleasant Valley)					
Oakland			Palestine	10.10	√
Park Springs			Peerless	1842	√
Peeridge			Pickton	1856	✓
Pickton Oil Field	10=0		Pine Forest	1853	√
Pleasant Grove (North)	ca 1870	✓	Pleasant Grove		✓
			(near Cumby)		
Pool Hill			Posey	1846	✓
Putnam Hill			Post Oak Grove	1848	
Post Oak Knob	ante 1909		Reilly Springs	1841	✓
Retina			Richland		✓
Ridgeway	1887	✓	Rock Creek		
Rockdale		✓	Ruff	1899	
Running Creek			Saltillo	1850	✓
Sand Hill	1850		Sandifer		
(South Sulphur)					
Seymore	1888	✓	Shady Grove	1883	
Sherley / Shirley	1870	✓	Shooks Chapel	1887	✓
Schooley Creek			South Liberty	1859	✓
Springtown			Smith's Lake		
Sulphur Bluff	1842	✓	Sulphur Bluff Oil Field		
Sulphur Springs	1854	✓	Sunny Slope		✓
(county seat)					
Tarrant	1843	✓	Tasewell	1875	✓
(original county seat)					
Thermo	ante 1910	✓	Tira	1850	✓
(Crush)					
Turkey Creek			Union	1856	✓
Vaden Creek			Valparaiso	ante 1903	
Valton	ante 1902		Weaver	1849	√
Weirville	1930		White Oak	1847	✓
			(near Weaver)		
White Oak Creek			Whie Oak Lake		
Who'd Thought It			Winterfield		✓
Wolfpen			Woodland	1855	
Yesner	ante 1901				



Historic School District Map of Hopkins County, Texas¹⁴

¹⁴ Hopkins County Genealogical Society, "Hopkins County School District Map," *Rural Schools of Hopkins County, Texas, Volume 1*, Sulphur Springs, Texas: self published, unknown date, page not numbered.

		Currently			Currently
Number	School District Name	Exists	Number	School District Name	Exists
1	New Home		2	Cornerville (Grotto)	
3	Black Oak		4	Parks	
5	Cotton Plant		6	Pickton	✓
				Currently known as Como-	
				Pickton	
7	Center Hill		8	Cartright	
9	Coats *		10	Winterfield	
11	Bethel (Woodland, Askew)		12	Elm Ridge	
13	Plymoth *		14	Chautauqua (Gum Pole, Rolph, Greenwood)	
15	Pine Forest (Saratoga, Mt. Pisgah, Bumble Bee)		16	Hickory Hill *	
17	Weaver (White Oak)		18	Evans Point (Daisy)	
19	Prairie Grove (Nubbin Fork, Pull Tight)		20	Saltillo (Twin Groc.)	✓
21	Stouts Creek *		22	Como (aka Carrol's Prairie, Bacchus) Currently known as Como- Pickton	√
23	Forest Academy		24	Maple Springs	
25	Prairie View (African-American)		26	Sulphur Bluff	✓
27	Hedge		28	Hopewell (Flora)	
29	Caney		30	Dike (Union Valley, Booneville)	
31	Ash Grove		32	Nelta (Kate, Pleasant Hill)	
33	Oak Dale		34	Independence (Cow Head, Hatchetville)	
35	Birthright (Lone Star)		36	Pleasant Valley * (Oak Grove)	
37	Oak Grove (Pleasant Valley)		38	South Sulphur * (Sand Hill)	
39	Dennis Chapel (Tira, Chapman Arms)		40	North Hopkins (Addran, Corinth)	✓
41	Macedonia		42	Crisp (Posey, Reuben)	
43	Peerless (Fairy Land, Hilldale, Gay's Mills)		44	Lindley *	


		Currently			Currently
Number	School District Name	Exists	Number	School District Name	Exists
45	Emblem		46	Willow Oak	
	(Soon-Over)			(Branom)	
47	Oakland		48	Branom	
				(Pecan, Greenwood)	
49	Mt. Zion *		50	Cassady	
51	Sunny Point		52	Cross Roads	
53	Palestine		54	Miller Grove	✓
55	Cedar Point #1		56	Cold Hill	
	(Cedar Point #2)		=0	(Bonanza, Fowler's Store)	
57	Greenview		58	Rural *	
59	Divide *		60	Center Point	
61	Brashear (Wiss Bossel)		62	Overland	
(2	(Wise Ranch)		<i>C</i> 1	Faully Charge	
63	Plunkett		64	Faulk Grove	
65	Ridgeway		66	(Branom, Whistle Hill) Gaffod Chapel	
0.5	Riugeway		00	(Cedar Grove, Tinrag,	
				Russell)	
67	Bradfield		68	Pleasant Grove	
07	(Antiock)		00	Trasant Grove	
69	Beckham		70	Tarrant	
71	Mt. Sterling		72	Mahoney	
	(W. Liberty)		. —	(White Oak)	
73	Unity *		74	Rock Dale	
75	Paint Rock		76	Barker Springs	
				(Shirley, Frazier)	
77	Shady Grove		78	Park Springs	
79	Union		80	Liberty	
				(S. Liberty)	
81	Arbala		82	Seymore	
	(Clifton's Prarie)			(Center Point)	
83	Grubbs		84	Sandifer	
85	Reilly Springs		86	Green Pond	
87	Hickory Grove		88	Star Ridge	
89	Martin Springs		90	Pickens *	
91	Rock Creek		92	Richland	
0.2	W7 1. O. 1		0.4	(Brinker)	
93	White Oak		94	Wood Springs	
0.7	(Weaver)		0.0	TNL -	
95	Sunny Slope *		96	Thomas (Chicken Printle)	
	Sulphur Springs	✓		(Chicken Bristle) Cumby	√
	Sulphur Springs Yantis	V ✓		Cullby	•
	1 anus	V			

- * 9 Coats near Winnsboro
 - 13 Plymoth near Como
 - 16 Hickory Hill location unknown
 - 21 Stouts Creek near Saltillo
 - 36 Pleasant Valley location unknown
 - 38 South Sulphur between Corinth and Tira
 - 44 Lindley near Peerless
 - 49 Mt Zion between Ridgeway and Sulphur Springs
 - 58 Rural possibly west of Cumby
 - 59 Divide near Brashear
 - 73 Unity west of Sulphur Bluff and east of Nelta
 - 90 Pickens location unknown, records indicate Sulphur __?__
 - 95 Sunny Slope location unknown



Historic Photos of Hopkins County Schools¹⁵

¹⁵ "Glaze, Maudie Evelyn," digital image, (Hopkins County TXGenWeb: Photos, (http://www.rootsweb.ancestry.com/~tx



Historic photos of churches located in Sulphur Springs, Hopkins County, Texas. 16

hopkin/photos.html: accessed 24 July 2016); Peerless School photograph, ca 1932; digital image ca 2014, privately held by Cyndi Harlin, [ADDRESS FOR PRIVATE USE,], Sulphur Springs, Texas, 2016; "TX Sulpher Springs 4 Public Schools Color," digital image, *Texas*, (http://www.family-images.com/tx/tx.htm: accessed 24 July 2016).

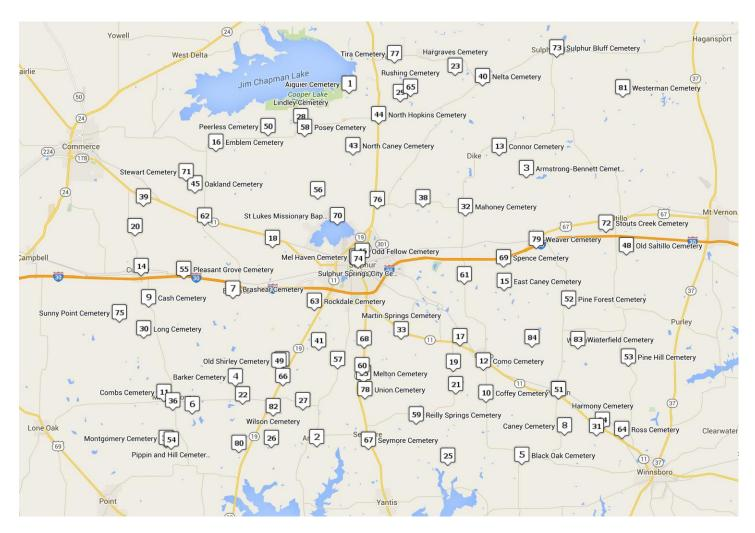
¹⁶ Baptist Church – Sulphur Springs – 1920's, First Methodist Church – Sulphur Springs – 1910 and Presbyterian Church – Sulphur Springs – 1920's, digital images, Hopkins County TXGenWeb: Photos, (http://www.rootsweb.ancestry.com/~tx hopkin/photos.html : accessed 24 July 2016).

Church records can be a valuable resource in genealogical research. Following you will find a compilation of many of the churches of Hopkins County:¹⁷

Church Name	Location	Church Name	Location
Adonia	Mitchell Creek	Arbala Road Church of Christ	Arbala
Arbala United Methodist	Arbala	Assembly of God – New Life	Sulphur Springs
Chuch		Worship Center	
Beckham Missionary Baptist	Sulphur Springs	Bibleway Lighthouse Church	Mahoney /
Church		, ,	Sulphur Springs
Birthright Baptist Church	Birthright	Birthright Methodist Church	Birthright
Black Oak Baptist Church	Sulphur Springs	Brashear Baptist Church	Brashear
Calvary Baptist Church		Caney Baptist	Pickton
Caney Church	Pleasant Grove	Center Point Church	Dike
Cedar Crest Christian	Sulphur Springs	Central Baptist Church	Sulphur Springs
Centro Cristiano de Adoracion	Sulphur Springs	Changed Life Church	Sulphur Springs
Asamblea de Dios			
Chapel Hill Baptist Church	Bonanza	Cherry Grove Church	Sulphur Springs
Christ Temple United	Sulphur Springs	Church of God	Sulphur Springs
Pentecostal Church			
Church of Jesus Christ of	Sulphur Springs	Como-Pickton Chapel	Como
Latter Day Saints			
Como United Methodist	Como	Cornerstone Baptist	Cumby
Church			
County Line Baptist	Yantis	Country Baptist Church	Sulphur Springs
Crimson River Cowboy Church		Cross Country Cowboy Church	Sulphur Springs
Cross Spur Cowboy Church	Pleasant Grove	Cumby First Baptist Church	Cumby
Cumby United Methodist	Cumby	Davis Street Baptist Church	Sulphur Springs
Church			
Dike Church of Christ	Dike	Divide Baptist Church	Divide
East Caney Baptist	Sulphur Springs	East Caney Church	Como
Emblem Church	Emblem	Evening Chapel C.M.E.	Sulphur Springs
Faith Tabernacle Full Gospel	Sulphur Springs	Family Life Church	Sulphur Springs
Pentecostal Church			
Fellowship Baptist	Como	Fellowship Christian Church	Sulphur Springs
First Assembly of God	Sulphur Springs	First Baptist Church of Como	Como
First Baptist Dike	Dike	First Baptist	Sulphur Springs
First Baptist Yantis	Yantis	First Birthright	Sulphur Springs
First Christian Church	Sulphur Springs	First Presbyterian Church	Sulphur Springs
First United Methodist	Sulphur Springs	First United Pentecostal Church	Sulphur Springs
Forest Academy Church	Como	Full Gospel House of Prayer	Sulphur Springs
Good News Christian Center	Sulphur Springs	Gospel Lighthouse	Sulphur Springs
Grace Baptist Fellowship	Sulphur Springs	Grace Family Church	Sulphur Springs

¹⁷ "Hopkins County Churches," *The News Telegram*, 24 May 2002, HTML edition, (http://www.myssnews.com/index.php?option=com_content&view=article&id=508:hopkins-county-churches: accessed 22 July 2016); *Hopkins County Churches*, database, *TX Home Town Locator* (http://texas.hometownlocator.com: accessed 22 July 2016), search criteria: US> Texas> Hopkins County TX> Features> Churches; *Churches in Sulphur Springs TX*, database, *Church Finder* (http://www.churchfinder.com/churches/tx/sulphur-springs: accessed 22 July 2016).

Church Name	Location	Church Name	Location
Greater Emmanuel MBC	Sulphur Springs	Greenpond Baptist Church	Greenpond
Greenview Church	Brashear	Greenwood Baptist	Saltillo
Heritage Outreach Ministries	Sulphur Springs	Hinnant Street Church of Christ	Sulphur Springs
Immanuel Baptist	Sulphur Springs	Independence Baptist Church	Sulphur Springs
Independence Church	Yantis	Lake Highlands Baptist Church	Sulphur Springs
Lake Pointe Church	Sulphur Springs	League Street Church of Christ	Sulphur Springs
Lee-Hi Baptist	Sulphur Springs	Liberty Fellowship Baptist	Sulphur Springs
Lighthouse	и и-рази и разгоди	Lord's Way Church of God in	Sulphur Springs
		Christ	~F ~ F8
Martin Springs Baptist	Martin Springs	Miller Grove Baptist	Miller Grove
Miller Grove United Methodist	Miller Grove	M.L.K. Drive Church of Christ	Sulphur Springs
Midway Church	Yantis	Mitchel Chapel Church of God	Sulphur Springs
		in Christ	
Morning Chapel Missionary	Sulphur Springs	Mount Sterling Church	Mount Sterling
Baptist Church		8	, and the second
Mount Zion Church	Cumby	Nazarene Church	Sulphur Springs
Nelta Church of Christ	Nelta	Nelta United Methodist	Nelta
New Beginnings Fellowship	Sulphur Springs	New Covenant Church	Sulphur Springs
Baptist			
New Life Worship Center	Sulphur Springs	New Shirley Baptist	Shirley
New Hope Church	Brashear	North Hopkins Church of Christ	Birthright
North Liberty Baptist	Mount Sterling	Oakland Presbyterian Church	Cumby
Old Saltillo Methodist	Saltillo	Old Tarrant Church	Sulphur Springs
Olive Branch Missionary	Sulphur Springs	Our Savior Lutheran Church	Sulphur Springs
Baptist			
Peerless Assembly of God	Peerless	Peerless Baptist Church	Peerless
Pickton First Baptist	Pickton	Pickton United Methodist	Pickton
Pine Hill Cumberland	Greenwood	Pine Forest United Methodist	Pine Forest
Presbyterian Church			
Pleasant Grove Church	Gafford Chapel	Pleasant Hill Baptist Church	Brashear
Posey Baptist Church	Posey	Reilly Springs Baptist Church	Reilly Springs
Saint James Catholic Church	Sulphur Springs	Saint Luke's Anglican Church	Sulphur Springs
Saint Luke Church	Gafford Chapel	Saint Luke Missionary Baptist	Sulphur Springs
Saint Philip's Episcopal	Sulphur Springs	Saltillo Baptist	Saltillo
Saltillo Church of Christ	Saltillo	Saltillo Methodist	Saltillo
Seventh Day Adventist	Sulphur Springs	Seymore Church of Christ	Seymore
Shady Grove Church		Shannon Oaks Church	Sulphur Springs
Shirley Church	Shirley	Shooks Chapel United Methodist	Sulphur Springs
South Liberty Baptist	Sulphur Springs	Southside Church of Christ	Sulphur Springs
Sulphur Bluff Assembly of God	Sulphur Bluff	Sulphur Bluff Baptist	Sulphur Bluff
Sulphur Bluff United Methodist	Sulphur Bluff	Tabernacle Baptist	Pickton
Tira United Methodist Church	Tira	The Gathering	Sulphur Springs
The Way Bible Church	Sulphur Springs	Trinity Baptist Church	Sulphur Springs
Trinity Harvest Church of God	Sulphur Springs	Union Baptist	Sulphur Springs
Weaver Baptist	Weaver	Wesley United Methodist	Sulphur Springs
White Oak Baptist	Yantis	Winterfield Baptist	Sulphur Springs



Cemetery Locations in Hopkins County¹⁸

View an interactive map of cemeteries located within Hopkins County, here.

¹⁸ "Cemeteries of Hopkins County, Texas," *Google My Maps*, (https://www.google.com/maps/d/viewer?mid=1qHrcfP QwFNJtD8R5ooH8VsEGSUM: accessed 25 July 2016); created utilizing data from FindaGrave, search for cemeteries located in Hopkins County, Texas, *FindaGrave*, (http://findagrave.com: accessed 25 July 2016).

Listing of cemeteries located within Hopkins County. If viewing this document in digital (PDF) format, Ctrl + Click on the underlined cemetery name and the corresponding Find-a-Grave page will open in your browser. ¹⁹

Мар		orowser.	
Location	Name	Location	Description / Notes
1	Aiguier Cemetery	Addran	
2	Arbala Cemetery	Arbala	
3	Armstrong Bennett	Dike	a.k.a. – Bennett Cemetery
	Banks Cemetery	Peerless	
4	Barker Cemetery	Greenview	Located on the Wright Farm, in a pasture approx. 400 yards off of the county road.
5	Black Oak Cemetery	Black Oak	
6	Bone and Proctor Cemetery	Miller Grove	
7	Brashear Cemetery	Brashear	
	Camp Ground Cemetery	Mount Zion	
8	Caney Cemetery	Sulphur Springs	
9	Cash Family Cemetery	Cumby	
	Causey Cemetery	Dike	
	Clapp Cemetery	Sulphur Springs	May not be able to see from the road during times of full foliage.
10	Coffey Cemetery	Como	
11	Combs Cemetery	Miller Grove	a.k.a. – Jordan Cemetery
12	Como Cemetery	Como	
13	Connor Cemetery	Dike	
14	Cumby Cemetery	Cumby	a.k.a. – Black Jack Grove and Theodocia
	Deaton Cemetery		Entry to cemetery is in Hopkins County, but the actual cemetery is located in Rains County.
15	East Caney Cemetery	Sulphur Springs	
16	Emblem Cemetery	Emblem	
17	Forest Academy Cemetery	Como	

_

¹⁹ Hopkins County, Texas Cemeteries search, *Findd ae*, (http://findagrave.com : accessed 25 July 2016).

Map Location	Name	Location	Description / Notes
	<u>Fowler</u>	Como	
	Fox Cemetery	Union	
18	Gafford Chapel	Gafford Chapel	
19	Gamblin Cemetery	Como	
20	Garoutte Cemetery	Branom	Small family cemetery overgrown and difficult to see.
	Graham Cemetery		
21	Greenpond Cemetery	Como	
22	Greenview Cemetery	Greenview	
	Greenwood Cemetery	Greenwood	
	Gregg Cemetery		
	<u>Hackleman</u>		Small family cemetery, with no public access.
23	Hargrave Cemetery	Nelta	
24	Harmony Cemetery	Harmony	
	Hurley Cemetery		Private
25	Independence Baptist Church Cemetery		
	<u>Irons Cemetery</u>		
26	<u>Ishmael Cemetery</u>		
	Johnson Family Cemetery	Brashear	
	Karney Family	Nelta	
27	<u>Liberty Cemetery</u>	Liberty	
28	<u>Lindley Cemetery</u>	Posey	
29	<u>Little Self Cemetery</u>	Birthright	
30	Long Cemetery	Cumby	
31	Long Family Cemetery	Harmony	
32	Mahoney Cemetery	Mahoney	
33	Martin Springs Cemetery	Martin Springs	
	McFall Cemetery	Nelta	Est. 1843
34	Mel Haven Cemetery	Sulphur Springs	

Map Location	Name	Location	Description / Notes
35	Melton Cemetery	Union	
36	Miller Grove Cemetery	Miller Grove	
	Mitchell Creek Cemetery	Sulphur Bluff	
	Montgomery Cemetery	Miller Grove	
38	Mount Sterling Cemetery	Dike	
39	Mount Zion Cemetery	Mount Zion	
40	Nelta Cemetery	Nelta	
41	New Hope Cemetery	Tazewell	
42	New Sherley Cemetery	Sherley / Shirley	a.k.a. – New Shirley Cemetery
	Newberry Cemetery	Nelta	
43	North Caney Cemetery		
44	North Hopkins Cemetery	North Hopkins	a.k.a Birthright Cemetery
45	Oakland Cemetery	Ridgeway	
46	Odd Fellow Cemetery	Sulphur Springs	a.k.a. – IOOF Cemetery
47	Old Pickton Cemetery	Pickton	Est. 1894
48	Old Saltillo Cemetery	Saltillo	a.k.a. – Saltillo Cemetery
49	Old Shirley Cemetery	Sherley / Shirley	a.k.a. – Old Sherley Cemetery
50	Peerless Cemetery	Peerless	
51	Pickton Cemetery	Pickton	a.k.a. – New Pickton Cemetery
52	Pine Forest Cemetery	Pine Forest	
53	Pine Hill Cemetery	Pine Hill	
54	Pippin and Hill Cemetery	Miller Grove	
55	Pleasant Grove Cemetery	Cumby	
56	Pleasant Grove Cemetery - North	Pleasant Grove	
57	Pleasant Hill Cemetery		
58	Posey Cemetery	Posey	
59	Reilly Springs Cemetery	Reilly Springs	Est. 1863
60	Restlawn Memorial Park	Sulphur Springs	
61	Richland Cemetery	Brinker	a.k.a. – Brinker Cemetery

Map Location	Name	Location	Description / Notes
62	Ridgeway Cemetery	Ridgeway	
	Robertson Cemetery	Como	
63	Rockdale Cemetery	Rockdale	
64	Ross Cemetery	Harmony	Small family cemetery located on private property.
65	Rushing Cemetery	Birthright	
66	Sanchez Family Cemetery		
67	Seymore Cemetery	Seymore	Est. 1884
68	Shooks Chapel Cemetery	Sulphur Springs	
69	Spence Cemetery	Sulphur Springs	
	Stephens Cemetery	Tazewell	
70	St. Lukes Missionary Baptist <u>Cemetery</u>	Sulphur Springs	
71	Stewart Cemetery	Ridgeway	
72	Stouts Creek Cemetery	Saltillo	
	Stuart Family Cemetery	Saltillo	
73	Sulphur Bluff Cemetery	Sulphur Bluff	
74	Sulphur Springs City Cemetery	Sulphur Springs	a.k.a. – City Cemetery
75	Sunny Point Cemetery	Cumby	
76	Tarrant Cemetery	Tarrant	a.k.a. – Old Tarrant Cemetery
77	Tira Cemetery	Tira	
78	<u>Union Cemetery</u>	Union	
	Waggoner Cemetery	Peerless	
79	Weaver Cemetery	Weaver	
80	Welch Cemetery	Bonanza	
81	Westerman Cemetery	Sulphur Bluff	
	Williams and Wilson Cemetery	Black Oak	
82	Wilson Cemetery	Greenview	
83	Winterfield Cemetery	Winterfield	
	Wise and Clifton Cemetery	Greenview	
84	Woodland Cemetery	Pickton	



Hopkins County Courthouse, through the years.²⁰

²⁰ Hopkins County Courthouse – Completed in February 1882 – Burned February 11, 1894, and Hopkins County Courthouse – Early 1900's, digital images, *Hopkins County TXGenWeb: Photos*, (http://www.rootsweb.ancestry.com/~txhopkin/photos.html: accessed 24 July 2016); "Hopkins County, Texas," digital image 4 of 6, *Courthouse History*, (http://courthouse history.com/gallery/states/texas/counties/hopkins: accessed 24 July 2016). *Hopkins County Courthouse photograph*, 2016; digital image, privately held by Cyndi Harlin [Address For Private Use,] Sulphur Springs, Texas, 2016.

The original county courthouse was built in Tarrant [first county seat] in 1853. However, the county seat was relocated to Sulphur Springs in 1868. A new courthouse was erected in the downtown square in 1882. This courthouse too was short lived, as a fire consumed the courthouse, jail and some commercial buildings located on the east side of the square in 1894.²¹ Fortunately no county records were lost to the fire; only some personal files belonging to the judge were damaged.²² The county replaced the courthouse with the existing 3-story fire-proof granite and sandstone structure in 1895 at a cost of \$75,000. A state historical marker was placed in 1975 and the courthouse was listed on the National Register in 1977. After the Texas Courthouse Preservation Program was developed by, then governor, George W. Bush, a major renovation was completed in 2002 at a cost of approximately \$4 million. The restoration was funded in part by a Courthouse Preservation grant, with the remaining funds being supplied by the county.²³

Location:

118 Church Street Sulphur Springs, Texas 75482

Website:

http://www.hopkinscountytx.org/



The majority of records available for Hopkins County are available through the Hopkins County Clerk's office, which is located one block behind the courthouse in the Hopkins County Annex Building:

Location:

128 Jefferson Street, Suite C Sulphur Springs, Texas 75482

Phone:

(903)438-4074

Email:

cclerk@hopkinscountytx.org 24

Website:

 $\frac{http://www.hopkinscountytx.org/default.aspx?Hopkin}{s_County/County.Clerk}$

Hours:

Monday – Friday 9:00 am – 5:00 pm

²¹ "Hopkins County Courthouse, Sulphur Springs, TX," *East Texas Historical Association*, (http://www.easttexas historical.org/v3/programs/terry/terry_2005_hopkins.htm: accessed 24 July 2016).

²² Pogue, Earl, (Hopkins County Genealogical Library, 611 N. Davis Street, Sulphur Springs, Texas), interview by Cyndi Harlin, 18 July 2016; transcript privately held by Harlin [ADDRESS FOR PRIVATE USE,] Sulphur Springs, Texas, 2016. Pogue, a volunteer at the Hopkins County Genealogical Library spoke from personal knowledge.

²³ "Hopkins County Courthouse, Sulphur Springs, TX," East Texas Historical Association.

²⁴ County Clerk, *Hopkins County Texas*, (http://www.hopkinscountytx.org/default.aspx?Hopkins_County/County.Clerk: accessed 24 July 2016); 128 Jefferson Street, Sulphur Springs, Texas, digital image, *Google Street View May 2013*, (https://www.google.com/maps: accessed 24 July 2016).

The Hopkins County Clerk's Office is the repository for property, vital, criminal, probate and civil records, from the inception of the county until present day. Record creation/retention began on the following dates:

Record Type:	Date:
Birth	1903
Marriage	1846
Death	unknown
Land	1846
Probate	1846 ²⁵

County Clerk Public Records – Online:

The following record sets can be accessed online at http://www.hopkinscountyonline.net or http://www.texasonlinerecords.com/clerk/index?office_id=1 One must first register for a free account before use of this site.

- Real Property Records 1967 to Present
- Criminal Records 1985 to Present
- Probate Records 1985 to Present
- Civil Records May 1989 to Present ²⁶

These are indexes only. For actual records, or records prior to these dates, you must visit the County Clerk's Office in person.

Divorce records are held by the **Hopkins County District Clerk**.

Genealogical Society, 611 N. Davis Street, Sulphur Springs, Texas, 18 July 2016.

²⁵ Hopkins County, Texas Genealogy, *FamilySearch Wiki*, (https://familysearch.org/wiki/en/index.php: accessed 24 July 2016). ²⁶ Debbie Shirley, "Hopkins County Clerk's Office Public Records Online," flyer, not dated, distributed by Hopkins County

HOPKINS COUNTY GENEALOGICAL SOCIETY

Founded in 1981, the Hopkins County Genealogical Society's mission is *To Preserve, To Protect, To Promote, To Provide and To Expand* the genealogical and historical materials relating to Hopkins County.²⁷ The Hopkins County Genealogical Library collection consists of numerous donated family vertical files and boxed collections, over 5,000 volumes of genealogy and history related books, microfilms of Federal Census records for every county located within the State of Texas. Many archival volumes of county records, including Justice of the Peace, Criminal Court, Civil Court, along with historic birth and death from Saltillo community are all housed at the genealogical library. In addition HCGS collection includes microfilm images of local newspaper archives, including the Sulphur Springs Gazette, Hopkins County Echo, Daily News Telegram, Sulphur Springs News Telegram and the Cumby Rustler, dating from 1906 to present day. The entire newspaper collection is in the process of being digitized and will soon be made available via the Portal to Texas History. ²⁸

The helpful staff of volunteers are always eager to assist you with your research needs. You may contact or visit HCGS at:

Physical Address

Hopkins County Genealogical Library Room Sulphur Springs Public Library 611 N. Davis Street Sulphur Springs, Texas 75482

Hours:

M, T, Th, & F: 9:00 am – 5:00 pm Wednesday: Closed Saturday: 9:00 am – Noon Sunday: Closed



Sulphur Springs Public Library²⁹

Mailing Address

Hopkins County Genealogical Society PO Box 624 Sulphur Springs, Texas 75483-0624

Website *:

http://www.hcgstx.org/

Phone:

(903)885-8523

Email:

hcgstx@suddenlinkmail.com

Facebook:

https://www.facebook.com/hcgstx ³⁰

²⁷ Hopkins County Genealogical Society, Our Story, (http://www.hcgstx.org/index.php/society/our-story : accessed 19 July 2016).

²⁸ Pogue, Earl, interview, 18 July 2016.

²⁹ Sulphur Springs Public Library, digital image, City of Sulphur Springs (http://sulphurspringstx.org/library/index.php: accessed 20 July 2016).

³⁰ Hopkins County Genealogical Society, (http://hcgstx.org : accessed 19 July 2016).

* The HCGS website is currently in the process of being updated.

To assist with your research, the library has 1 microfilm reader with print access, three public-use computers with internet access and a photocopier available. Current photocopy and print prices are as follows:

Letter and Legal Size - Photocopies or Standard Prints
 Letter Size - Microfilm Prints
 \$.35 ea.

Photography of items in the collection is allowed. Please remember, that no food or drinks are to be brought into the genealogical library.³¹

Online Records:

The Hopkins County Genealogical Society also offers on-line abstracted databases:

Database	URL
Hopkins County Births, 1926-1945	http://www.hcgstx.org/index.php/records/births
Deaths in Hopkins County – Cemetery	http://www.hcgstx.org/index.php/records/hcdeathrecords
Records	
(Includes all deaths recorded in Hopkins	
County, from the earliest records available	
until 2011)	
Burial Sites: Cemeteries - Listed	http://www.hcgstx.org/index.php/records/burial-
(Compiled listing of all known cemeteries	sites/cemeteries-listed
located in Hopkins County)	
Burial Sites: Cemeteries – Mapped	http://www.hcgstx.org/index.php/records/burial-
	sites/cemeteries-mapped
Burial Sites: Confederate Grave Sites	http://www.hcgstx.org/index.php/records/burial-
	sites/confederate-grave-sites
Hopkins County Place Names	http://www.hcgstx.org/index.php/records/places
Land Grant Returns for Hopkins County	http://www.hcgstx.org/index.php/records/land-grant-returns
Hopkins County Men and Women in the	http://www.hcgstx.org/index.php/records/more-hopkins-
Armed Forces, World War II	county-resources/34-features/339-world-war-ii
Hopkins County Civil War Roster	http://www.hcgstx.org/index.php/records/more-hopkins-
(downloadable .TXT file)	<u>county-resources</u>
Towns of Hopkins County Business and	http://www.hcgstx.org/index.php/records/more-hopkins-
Professional People, ca 1884-1885	county-resources/34-features/340-hopkins-coounty-towns
(from various sources)	

³¹ Pogue, Earl, interview, 18 July 2016.

Hopkins County Genealogical Society Publications Available for Purchase:

Publications, abstracts, transcriptions and indexes compiled by the Hopkins County Genealogical Society³²:

Group	Title	Details	Cost
Birth	Combined Surname Index to Hopkins County Probate Birth Records, Books 1 – 3	389 pages	\$40.00
	Hopkins county Probate Birth Records, Book 2 Q – Z & Book 3 A – Z, Volume 3	302 Pages	\$35.00
	Hopkins County Probate Birth Records, Book 1, Volume 1, A – G **	351 pages	\$35.00
	Hopkins County Probate Birth Records, Book 1, Volume 2, H – O **	263 pages	\$35.00
	Hopkins County Probate Birth Records, Book 1, Volume 3, P – Z **	293 pages	\$35.00
	Hopkins County Probate Birth Records, Book 2, Volume 1, A – G **	306 pages	\$35.00
	Hopkins County Probate Birth Records, Book 2, Volume 2, H – P **	342 pages	\$35.00
Books	1895, Hopkins County, Texas: A Souvenir Booklet of the Sulphur Springs Gazette, reprint		\$20.00
	Healing Waters (by Barbara McCarley)	44 pages	\$10.00
	Pioneers of Hopkins County: Stories of Pioneer Families, Volume 1 (reprint, soft cover).	348 pages, with Index	\$40.00
	Pioneers of Hopkins County: Stories of Pioneer Families, Volume 2 (hard cover)	366 pages, with Index	\$40.00
	World War I Soldiers of Hopkins County		\$60.00
Burials & Funeral	Brashear Cemetery ****	155 pages, with Index	\$20.00
	Civil War Soldiers in Memphis, Tennessee National Cemetery (includes burials of Union and Confederate Soldiers and Sailors)	Alphabetical, 142 pages	\$15.00
	Day Funeral Home Records	50 pages, with Index	\$20.00
	Murray Funeral Home Records, Book 1, 1919 - 1929	Alphabetical, 106 pages	\$10.00
	Murray Funeral Home Records, Book 2, 1930 – 1933	Alphabetical, 110 pages	\$10.00

³² Hopkins County Genealogical Library Room, Sulphur Spring Public Library, 611 N. Davis Street, Sulphur Springs, Texas.

Group	Title	Details	Cost
	Murray Funeral Home Records,	Alphabetical, 106 pages	\$10.00
	Book 3, 1933 – 1935	A1-1-1-4-1 106	¢10.00
	Murray Funeral Home Records, Book 4, 1935 – 1940	Alphabetical, 106 pages	\$10.00
	Murray Funeral Home Records,	Alphabetical, 105 pages	\$10.00
	Book 5, 1940 – 1950		7 - 3 - 3
	Murray Funeral Home Records,	Alphabetical, 96 pages	\$10.00
	Book 7, 1961 – 1963, Pocket Book		
	Ledger 1917 – 1930 and Loose Death		
	Certificates , 1933 – 1935		+ +
	Restlawn Memorial Park ***	Alphabetical, 80 pages	\$15.00
	Sulphur Springs City Cemetery	110 pages, with Index	\$10.00
	Enumeration, Eastside Addition – North	105 magaz with Inday	\$10.00
	Sulphur Springs City Cemetery Enumeration, Eastside Addition – South	105 pages, with Index	\$10.00
	Sulphur Springs City Cemetery	202 pages, with Index	\$20.00
	Enumeration, Hillcrest Addition		
	Sulphur Springs City Cemetery	88 pages, with Index	\$10.00
	Enumeration, Hillcrest Northside Add.		
	Sulphur Springs City Cemetery Enumeration, Old Section	82 pages, with Index	\$10.00
	Sulphur Springs City Cemetery	163 pages, with Index	\$15.00
	Enumeration, Sunset Addition	103 pages, with findex	Φ13.00
	Sulphur Springs City Cemetery Master Index	102 pages	\$10.00
	Tapp Funeral Home Burial Index,	98 pages	\$15.00
	July 1944 – June 1991	76 pages	\$13.00
	Murray Funeral Home Records,	Alphabetical, 108 pages	\$10.00
	Book 6, 1951 – 1961	, ,	
Census	1850 Hopkins County Census	Full transcription, 65 pages, Index	\$12.00
	1860 Hopkins County Census	Full transcription, 222 pages,	\$20.00
		Index	
	1870 Hopkins County Census	Full transcription, 380 pages,	\$35.00
	1000 77 14 0	Index	φ π ο οο
	1880 Hopkins County Census	Full transcription, 551 pages,	\$50.00
	1000 Hanking County Congue	Index Full transcription, 635 pages,	\$60.00
	1900 Hopkins County Census	Index	\$00.00
	1910 Hopkins County Census, Index of	200 pages	\$20.00
	all Names	200 pages	Ψ20.00
	1910 Hopkins County Census, Volume 1	Full transcription, 508 pages,	\$50.00
		Index	,
	1910 Hopkins County Census, Volume 2	Full transcription, 467 pages,	\$50.00
	,	Index	
	1920 Hopkins County Census, Index of all Names	282 pages	\$25.00

Group	Title	Details	Cost
	1930 Hopkins county Census, Index of all Names	225 pages	\$25.00
Court Minutes	Hopkins County Court Minutes (Commissioners Court), Volume 1, October 1846 – February 1852	131 pages, with Index	\$15.00
	Hopkins County Court Minutes (Commissioners Court), Volume 2, February 1852 – June 1856	125 pages, with Index	\$15.00
	Hopkins County Court Minutes (Commissioners Court), Volume 3, August 1856 – May 1859	63 pages, with Index	\$8.00
Death	Hopkins County Death Records Index, Volume 1, 1903 – 1950 *	198 pages	\$25.00
	Hopkins County Death Records Index, Volume 2, 1950-1987 *	235 pages	\$25.00
Inquests	Hopkins County Inquest Ledger, 1894 - 1952	128 pages, with Index	\$10.00
Jail Records	Hopkins County Jail Records, 1875 – 1890	71 pages, with Index	\$10.00
Marriage	Hopkins County Marriage Books, 1-5, 1846-1890	371 pages	\$40.00
	Hopkins County Marriage Books, 6-10, 1890-1901	190 pages	\$25.00
Newspaper	Daily News-Telegram, Genealogical Abstracts, 1939	115 pages, with Index	\$20.00
	Harting's Tales of Home, Sulphur Springs, Texas (Sulphur Springs newspaper articles, ca 1910)	32 pages, with Index	\$5.00
	Hopkins County Echo, Genealogical Abstracts, 1921	80 pages, with Index	\$18.00
	Hopkins County Echo, Genealogical Abstracts, 1932	169 pages, with Index	\$22.00
	Hopkins County Echo, Genealogical Abstracts, 1935	181 pages, with Index	\$22.00
	Hopkins County Remembered (News-Telegram columns, ca 1937, about early pioneers and settlements of Hopkins County, Texas)	103 pages, Name and Place Index	\$15.00
	Sulphur Springs Enterprise, Reproduction, October 29, 1887		\$1.00
	Sulphur Springs Gazette, 1919 and Daily News-Telegram, 1938, Genealogical Abstracts	154 pages, with Index	\$2.00
	Sulphur Springs Gazette, Reproduction, March 7, 1874		\$1.00
	The Cumby Rustler, Abstracts, 1908	71 pages, with Index	\$15.00

Group	Title	Details	Cost
	The Cumby Rustler, Abstracts, 1909	130 pages, with Index	\$20.00
	The Cumby Rustler, Abstracts, 1910	93 pages, with Index	\$18.00
	The Cumby Rustler, Abstracts, 1911	99 pages, with Index	\$18.00
	The Cumby Rustler, Abstracts, 1912	123 pages, with Index	\$20.00
	The Daily News-Telegram, Genealogical Abstracts, 1930	109 pages, with Index	\$18.00
Probate Minutes	Hopkins County Probate Minutes (Original Minutes), Volume 1, November 1846 – September 1853	174 pages, with Index	\$20.00
	Hopkins County Probate Minutes (Original Minutes), Volume 2, October 1853 – September 1857	147 pages, with Index	\$20.00
Quarterly / Newsletter	Hopkins County Heritage	HCGS Quarterly Back Issues	\$5.00 ea
Surname Charts	Roots and Branches, Volume 1	Information from submitted surname charts, 58 pages, with Index	\$8.00
	Roots and Branches, Volume 2	Information from submitted surname charts, 72 pages, with Index	\$10.00
	Roots and Branches, Volume 3	Information from submitted surname charts, 128 pages, with Index	\$15.00
	Roots and Branches, Volume 4	Information from submitted surname charts, 347 pages, with Index	\$25.00
	Roots and Branches, Volume 5	Information from submitted surname charts, 241 pages, with Index	\$20.00
	Roots and Branches, Volume 6	Information from submitted surname charts, 283 pages, with Index	\$20.00
Tax Rolls	Tax Roll of Hopkins County, Texas 1894	150 pages, with Index	\$20.00
	Tax Rolls of Hopkins County, Texas 1846 – 1856	309 pages, with Index	\$20.00

^{*} From microfilm.

You may purchase books and publications in person [stock can vary] or by mail at the following address:

Hopkins County Genealogical Society, PO Box 624, Sulphur Springs, Texas 75483-0624 Sales tax of 8.25% will be added to the prices listed above. Please contact HCGS for shipping fees.

^{**} Includes names of child, father and mother, along with sex, race, date of birth, book and pages of original documents

^{***} From multiple sources.

^{****} Includes photographs of all tombstones, transcribed by Brandon Darrow.

Texas Heritage Book Shop (Non-HCGS published books):

Books currently available through the Hopkins County Genealogical Society, Texas Heritage Book Shop (These are not actual HCGS publications. Please see the section above for HCGS publications) ³³:

Book	Description	Cost
McDonald, Bobby. A Place Called Hopkins County. Bobby McDonald, 2000.	Interviews of older residents who tell stories of early Hopkins County history	\$27.95
McDonald, Bobby. <i>Plowing Deep.</i> Bobby McDonald, 2001.	More local stories about early Hopkins County history.	\$27.95
Sinclair, Katie. Katie's Stories: Life Before, During and After the Depression and World War II. Sulphur Springs, Texas: Sinclair, Katie, date unknown.	Autobiography of Katie (Freeman) Sinclair	
McDonald, Bobby. Out of Darkness: The Black Face of Hopkins County: Volume III. Sulphur Springs, Texas: Bobby McDonald, 2001.	The story of African American history in Hopkins County.	\$27.95
Cimarolli, Mary. <i>The Bootlegger's Other Daughter</i> . College Station, Texas: Texas A&M University Press, 2003.	The memoir of Mary Cimarolli, from her perspective of a child growing up in rural East Texas during the Great Depression through the Second World War.	\$24.95
Davis, Mary Leta. Building on Trust: A History of the Sulphur Springs Loan & Building Association, 1st Edition. Sulphur Springs, Texas: The Association, 1995.	The history of Sulphur Springs Loan & Building Association.	\$10.00
Darrow, Brandon. Miller Grove School Pictorial History Book. Balfour Yearbooks, 2011.	150 years of school memories, lists of graduates, individual and group photos.	\$30.00
Hallman, Patsy. Miller Grove Methodist Church History. Unknown Publisher, unknown publication date.	History of the community church plus cemetery listings.	\$16.63
, 1895, Hopkins County, Texas: A Souvenir Booklet of the Sulphur Springs Gazette, reprint. Sulphur Springs, Texas: Hopkins County Genealogical Society, 2016.		\$20.00
Hallman, Patsy. Letters from Miss Edna: 1925-1975. Bloomington, Indiana: AuthorHouse, 2005.	Comprised of 115 letters written by Miss Edna, revealing the story of the life and experiences of an ordinary person during a time of great change.	18.50
Sulphur Springs Sesquicentennial Committee. <i>Taste</i> , <i>Tales and Traditions: 150 Years in Sulphur Springs</i> . Sulphur Springs, Texas: Echo Publishing Company, 2004.		\$40.00

³³ Texas Heritage Bookshop Collection, on display in the Hopkins County Genealogical Library Room, Sulphur Spring Public Library, 611 N. Davis Street, Sulphur Springs, Texas.

Book	Description	Cost
Hatley, Allen G. <i>The First Texas Legion</i> . Eagle Lake, Texas: Centex Press, 2004.	The story of the Texas Confederate regiment that began in Lavaca County, Texas and grew into one of the only two "Legions" raised in Texas during the Civil War.	\$31.95
Winniford, Lee. Following Old Fencelines: Tales from Rural Texas. College Station, Texas: Texas A&M University Press, 1998	The author writes of memories from her childhood in Hopkins County.	\$29.95
Rister, Carl Coke. <i>Robert E. Lee in Texas</i> . Norman, Oklahoma: University of Oklahoma Press, 2004.	The story of the great general's career and service in Texas during the four years just preceding the Civil War.	\$19.95
Ainsworth, Jim H. Biscuits Across the Brazos: Recollections of a Memorable Horseback and Covered Wagon Journey. Santa Fe, New Mexico: Sunstone Press, 2010.	Recollections of the pain and pleasure of retracing an ancestral journey by wagon and horseback to Delta County, Texas.	\$15.00
Ainsworth, Jim H. Home Light Burning: A Novel Based on Actual Facts and Events. Santa Fe, New Mexico: Sunstone Press, 2009.	A story of two Confederates trying to return to Texas after the war to piece together shattered former lives.	\$24.95
Pickering, David and Judith M. Falls. Brush Men and Vigilantes: Civil War Dissent in Texas. College Station, Texas: Texas A&M University Press, 2004.	Depicts how tension led to violence that took place in Hunt and Hopkins Counties during and after the Civil War.	\$16.95
Tuck, June England. Civil War Shadows in Hopkins County, Texas. Sulphur Springs, Texas: J.E. Tuck Publisher, 1993.		\$60.00
Cross, Jo Ann M. <i>Brinker Community History</i> . Unknown publisher, unknown publication date.		\$50.00
Post, Gerald. Alive and Good to Know (Pine Forest). Unknown publisher, unknown publication date.		\$60.00
Minter, Thomas J. Stories of Saltillo: About the People, Places and Events Over Time in a Small Prairie Town in East Texas. Booklocker.com, Inc., 2008.	A collection of true stories about people and events in Saltillo, Hopkins County, Texas.	\$16.95
Hallman, Patsy. <i>Tales From Miller Grove</i> . Nacogdoches, Texas: Media Contractors, 2007.	The book covers the early history of Miller Grove and how a trading post turned into a permanent settlement, in addition to the tales of early residents and life in the small Hopkins County community.	\$30.00
Texas State Genealogical Society. Texas First Families, Volume 1. TSGS, 2000.	Lineages, names and addresses of the submitters of the first 2,400 applications for certificates of the one of the Texas first family groups.	\$35.00
Texas State Genealogical Society. Texas First Families, Volume 2. TSGS, 2004.	Lineages, names and addresses of the submitters of the applications numbered 2401 through 5278 for certificates of the one of the Texas first family groups.	\$35.00

Book	Description	Cost
Texas State Genealogical Society. Texas First	Lineages, names and addresses of the	\$60.00
Families, Volume 1&2.	submitters of the first 5,278 applications	
	for certificates of the one of the Texas	
	first family groups.	
McCarley, Barbara. Healing Waters, Sulphur	How the 100 bubbling springs that	\$10.00
Springs, Hopkins County, Texas. Sulphur	watered a 4 acre campground were	
Springs, Texas: Hopkins County Genealogical	marketed as healing mineral springs to	
Society, 1996.	attract tourism, beginning in the pre-	
W' LA C P' M H. 'A E A D . A CL . I	Civil War era in Hopkins County.	¢10.00
Wright, Celia M. Heritage From the Past: Sketches	History of Hopkins County, along with	\$10.00
from Hopkins County History. Sulphur Springs,	biographical sketches of prominent	
Texas: The Shining Path Press, 1959.	families and events.	\$10.00
Pearce, John. Ever Remember: The Days of 1913-	Based on the diary of teenager Alma	\$19.99
1914. Buffalo Gap, Texas: State House Press, 2014.	Caldwell, of Sulphur Springs, Texas, along with newspaper articles.	
Pearce, John. Sulphur Springs High School Football	along with newspaper articles.	\$15.00
History, CD ROM, digital images. Unknown		\$13.00
publisher, unknown publication date.		
Hopkins County Historical Society. Hopkins County	Photos of places and people, most being	\$60.00
Pictorial History, Volume 2. Unknown publisher,	titled with names.	Ψ00.00
1995.	tried with hames.	
Bay, Elaine Nell. Rains County. Charleston, South	Pictorial History of Rains County,	\$20.30
Carolina: Arcadia Publishing, 2011.	Texas.	·
Petty, Ryan. The Life He Never Knew. Casper,	A historic fiction novel about the life of	\$15.00
Wyoming: Whiskey Creek Press, 2011.	a Confederate Soldier named Thomas.	
Kelsey, Mavis P, Sr., Donald H. Dyal and Frank	Photos and history for each of the 254	\$22.95
Thrower. The Courthouses of Texas. College Station,	county courthouses in the State of	
Texas: Texas A&M University Press, 2007.	Texas.	
St. Clair, Gladys. A History of Hopkins County,	Used, now out of print, with limited	\$75.00
Texas. Texian Press, 1965.	copies available.	
Mayfield, Janna. The Men and Women in World War	Used, now out of print, with limited	\$75.00
II from Hopkins County, Texas. Fort Worth, Texas:	copies available.	
Mayfield Publication, unknown date.		
Cagle, Carrol D and Janet K. Warter. The Lineage		\$20.00
of Andreas Brünckner / Brinker, 1699-1764, fourth		
edition. Baltimore, Maryland: Gateway Press, Inc.,		
2009.		#100.00
Fleming, E. B., Early History of Hopkins County,	Used, now out of print, with limited	\$100.00
Texas: Biographical Sketches and Incidents of the	copies available.	
Early Settled Families. Unknown publisher, 1902.		

You may purchase books in person or by mail at the following address:

Hopkins County Genealogical Society, PO Box 624, Sulphur Springs, Texas 75483-0624

Stock varies, so please contact the HCGS directly for availability. Sales tax of 8.25% will be added to the prices list above. Please contact HCGS for shipping fees.

Hopkins County First Families and Pioneer Families Certificates:

Two commemorative certificates are available to individuals who directly or collaterally descend from an ancestor who settled in Hopkins County prior to certain dates. Proof of lineage and ancestor residency required with application and the cost for either certificate is \$25.00. The settlement dates are as follows:

• First Families of Hopkins County - arrived prior to 25 March 1871

Pioneer Families of Hopkins County
 - arrived between 26 March 1846 and 25 March 1896

Applicants are not required to be residents of Hopkins County or members of the Hopkins County Genealogical Society. Contact HSGS for an application.³⁴

Membership in the Hopkins County Genealogical Society:

Annual memberships run from January 1st through December 31st and includes HCGS quarterly, which is published in March, June, September and December. Dues are as follows³⁵:

• Individual \$20.00

• Family (2 adults living in the same household – includes one quarterly) \$25.00

The society meets at the library on the third Thursday of each month, except June through August. See HCGS website for application³⁶.

_

³⁴ Hopkins County Genealogical Society, Hopkins County First Families, (http://www.hcgstx.org/index.php/society/membership: accessed 24 July 2016).

³⁵ Hopkins County Genealogical Society, Membership, (http://www.hcgstx.org/index.php/society/membership: accessed 24 July 2016).

³⁶ Pogue, Earl, interview, 18 July 2016.

HOPKINS COUNTY MUSEUM AND HERITAGE PARK



The Hopkins County Museum is housed in the former home of George H. Wilson, which was built in 1910. Some notable collections on display at the museum include Civil War memorabilia, Caddo Indian relics and women's period apparel. In addition to the museum, the eleven-acre Heritage Park includes multiple historical buildings which have been relocated to the park for the purpose of restoration and preservation. These historic buildings include, among others, a working blacksmith shop, the first

brick home in the county, a country store and post office, a grist mill, log houses, farm homes and a chapel.

Location:

416 North Jackson Street Sulphur Springs, Texas

Phone:

(903)885-2387

Website:

http://www.hopkinscountymuseum.org/

Museum Hours:

10:00 am – 2:00 pm Tuesday through Saturday Closed Sunday & Monday Closed: Major Holidays

Park Hours:

Open the same hours as the museum. However, historic buildings will be open only during annual events and for groups by appointment. Guided tours are also available by special arrangement.

Admission:

Adults and children 12 years of age and older:	\$ 5.00
Children under 12 years of age:	\$ 3.00
Guided tour of buildings and grounds (per Adult):	\$10.00

The Heritage Park Chapel is also available for wedding ceremony rentals. Please visit the website for details.³⁷

³⁷ The Hopkins County Museum and Heritage Park, (http://www.hopkinscountymuseum.org/: accessed 24 July 2016).

SOUTHWEST DAIRY MUSEUM



Location:

1210 Houston Street Sulphur Springs, Texas 75482

Phone:

(903)439-MILK

Constructed in a typical dairy-farm style, the 10,000 square foot Southwestern Dairy Museum features a series of historical exhibits which depict the life on a dairy farm in America before the introduction of electricity in the rural areas. Visitors may also participate in demonstrations such as separating cream. The main purpose of the museum is to preserve the history of the Southwestern dairy industry and supported by the alliance of the Southwestern Dairy Farmers, which is comprised of dairy farmers from Texas, New Mexico, Kansas, Missouri, Oklahoma, Virginia, Kentucky and North Carolina. 39

Museum Hours of Operation:

Monday – Fridiay: 9:00 am – 4:00 pm Open to the Public

Website:

https://www.southwestdairyfarmers.com

³⁸ Sulphur Springs, Texas: Southwest Dairy Center and Museum – Big Cows, digital image, *RoadsideAmerica* (http://www.roadsideamerica.com/tip/7087: accessed 24 July 2016); *Southwest Dairy Farmers, Museum*, (https://www.southwestdairyfarmers.com/pages/museum: accessed 24 July 2016);

³⁹ Southwest Dairy Farmers, About Us, (https://www.southwestdairyfarmers.com/pages/about : accessed 24 July 2016).

ON-LINE REPOSITORIES AND DATABASES

In addition to the standard "go-to" databases, such as Ancestry.com, FindaGrave.com, FamilySearch.org, Fold3.com, etc., the following databases can prove useful in your research endeavors.

Online Repository / Database

Bureau of Land Management – General Land Office	Land patent database.
Early History of Hopkins County, Texas: Biographical Sketches and Incidents of the Early Settled Families (digitized book written by E.B. Fleming in 1902).	This book contains information about Hopkins County, including Directories for Sulphur Springs and Nelta, chapters about important places and events in the history of the county, biographical sketches of individuals and families who settled the county, and a list of county officials.
Family Search Wiki – Hopkins County, Texas	Listing of various genealogy related resources for Hopkins County.
Texas State Historical Association	THE SOURCE for the history of Texas and its people.
The Portal to Texas History	Maintained by the University of North Texas, a growing collection of resources relating to Texas History, included historic newspapers, maps and photographs.
TX Gen Web – Hopkins County, Texas (RootsWeb)	County History and Community Information, along with transcriptions and/or abstracts of vital records, obituaries, family group sheets, family histories, cemeteries, churches, etc.
US Gen Web – Hopkins County Texas	Transcriptions and/or abstracts of various Bible, Census, Church, Land, Military and Vital Records relating to Hopkins County.

Sources

128 Jefferson Street, Sulphur Springs, Texas. Digital image. *Google Street View May 2013*. https://www.google.com/maps : 2016.

Adams, Florence Chapman. "Communities in Hopkins County." *Hopkins County and Our Heritage*. Unknown publisher, ca 1976. Digital Images, *FamilySearch.org*. https://dcms.lds.org/delivery/Delivery ManagerServlet?dps_pid=IE6215186: 2016.

"Cemeteries of Hopkins County, Texas." *Google My Maps*. https://www.google.com/maps/d/viewer?mid=1qHrcfPQwFNJtD8R5ooH8VsEGSUM: 2016.

Churches in Sulphur Springs TX. Database. Church Finder (http://www.churchfinder.com/churches/tx/sulphursprings : 2016.

City of Sulphur Springs. http://www.sulphurspringstx.org/: 2016.

County Clerk. *Hopkins County Texas*. http://www.hopkinscountytx.org/default.aspx?Hopkins_County/County.Clerk: 2016.

Fenstermacher, Sam. "Texas Escapes." *Hopkins County, Texas*. http://www.texasescapes.com/Counties/Hopkins-County-Texas.htm: 2016.

FindaGrave. http://findagrave.com: 2016.

Handbook of Texas Online. http://www.tshaonline.org: 2016.

"Hopkins County Churches." The News Telegram, 24 May 2002. HTML. http://www.myssnews.com/index.php?option=com_content&view=article&id=508:hopkins-county-churches: 2016.

Hopkins County Churches. Database. TX Home Town Locator, http://texas.hometownlocator.com: 2016.

Hopkins County Courthouse photograph, 2016. Digital image. Privately held by Cyndi Harlin [ADDRESS FOR PRIVATE USE,] Sulphur Springs, Texas, 2016.

"Hopkins County Courthouse, Sulphur Springs, TX." *East Texas Historical Association*. http://www.easttexas historical.org/v3/programs/terry/terry_2005_hopkins.htm: 2016.

Hopkins County Genealogical Society. http://www.hcgstx.org: 2016.

Hopkins County Genealogical Society. "Hopkins County School District Map." *Rural Schools of Hopkins County, Texas, Volume 1.* Sulphur Springs, Texas: self published, unknown date, page not numbered.

Hopkins County Genealogical Library Room, Sulphur Springs Public Library. 611 N. Davis, Street, Sulphur Springs, Hopkins County, Texas: 2016.

Hopkins County Museum and Heritage Park. http://www.hopkinscountymuseum.org/: 2016.

"Hopkins County, Texas" Digital image 4 of 6. *Courthouse History*. http://courthouse history.com/gallery/states/texas/counties/hopkins: 2016.

Hopkins County, Texas Genealogy. FamilySearch Wiki. https://familysearch.org/wiki/en/index.php: 2016.

Hopkins County TXGenWeb: Photos. http://www.rootsweb.ancestry.com/~txhopkin/photos.html: 2016.

Maps of U.S. Maps of Texas. http://www.mapofus.org/texas : 2016.

Peerless School photograph, ca 1932. Digital image ca 2014. Privately held by Cyndi Harlin, [ADDRESS FOR PRIVATE USE,], Sulphur Springs, Texas, 2016.

Pogue, Earl. (Hopkins County Genealogical Library, 611 N. Davis Street, Sulphur Springs, Texas). Interview by Cyndi Harlin, 18 July 2016. Transcript privately held by Harlin [ADDRESS FOR PRIVATE USE,] Sulphur Springs, Texas, 2016. Pogue, a volunteer at the Hopkins County Genealogical Library spoke from personal knowledge.

Shirley, Debbie. "Hopkins County Clerk's Office Public Records Online." flyer, not dated.

Southwest Dairy Farmers. https://www.southwestdairyfarmers.com/: accessed 2016.

Sulphur Springs, Texas: Southwest Dairy Center and Museum – Big Cows. Digital image. *RoadsideAmerica*. http://www.roadsideamerica.com/tip/7087: 2016.

Texas Almanac. *Hopkins County*. http://texasalmanac.com/topics/government/hopkins-county: 2016.

Texas Association of Counties. *Texas County Maps*. https://www.county.org/texas-county-government/resources/Pages/Maps.aspx: 2016.

Texas Escapes: Hopkins County Maps. http://www.texasescapes.com/Counties/Hopkins-County-Texas.htm: 2016.

Texas Heritage Bookshop Collection. On display in the Hopkins County Genealogical Library Room. Sulphur Spring Public Library, 611 N. Davis Street, Sulphur Springs, Texas, 2016.